



Soil network in Ottensheim

Ulrike Böker Mayoress of Ottensheim 13 October 2011













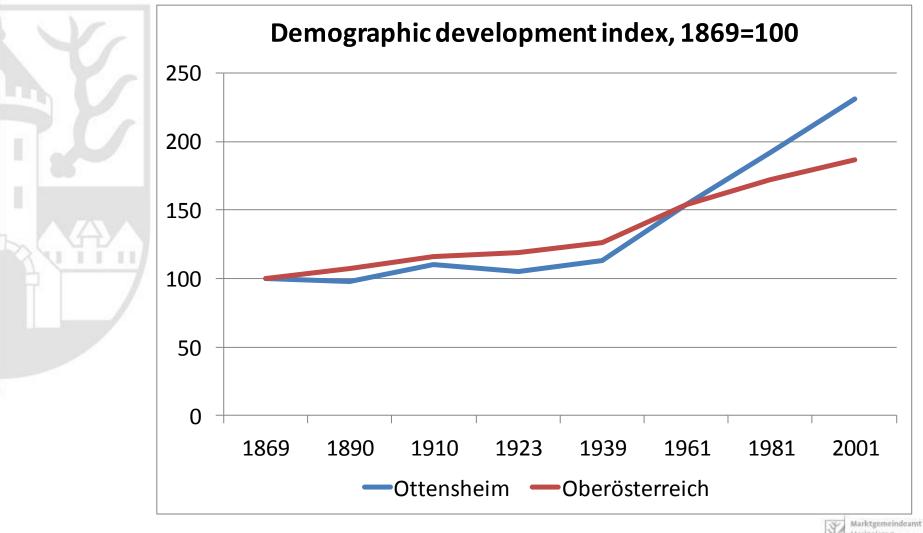


A few data...

- 4,600 inhabitants
- 270 m AA (metres above the Adriatic)
- 11,84 km2
- ...and facts
 - Member municipality of the Climate Alliance
 - Member municipality of the Land and Soil Alliance (ELSA)
 - Member municipality of the Local Agenda 21

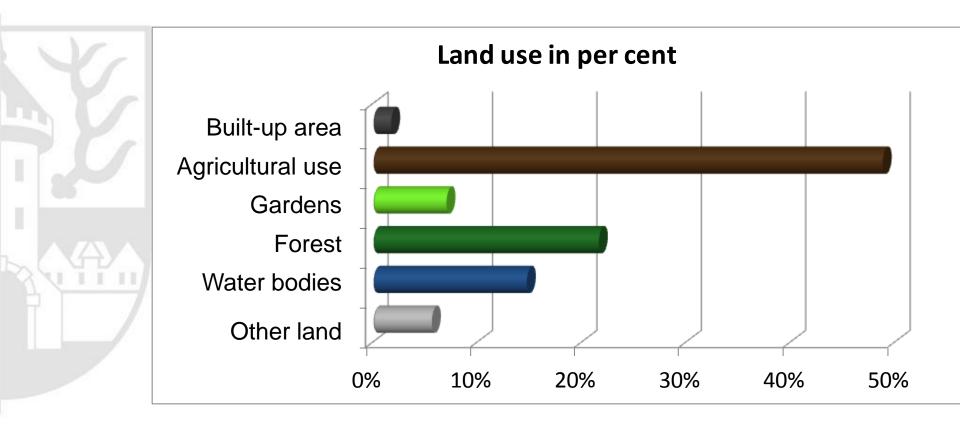






Marktplatz 7 4100 Ottensheim T (+ 43 – 72 34) 82 255 – 0 www.ottensheim.eu









Room search project Managed grassland with fruit trees Community bicycle uwe region (Urfahr West) energy model Ottensheim products Land rehabilitation: Marktau Economic axis B127 Danube ferry Local development scheme **Open Air "Green Project" Bioregion Mühlviertel** Shared Space Town centre development Friday market Mühlviertel resource plan





















FRIDAYMARKET





COMMUNITY BIKE





- Target
 - A dynamic and lively town centre which is pleasant to live in
- Time frame
 - 2010/2011
- Active participants
 - Home owners, experts, tenants, interested parties
- Activities
 - Information evenings
 - Showroom and panel discussions
 - Room exchange





Managed grassland with fruit trees Community bicycle uwe region (Urfahr West) energy model Ottensheim products Land rehabilitation: Marktau Economic axis B127 Danube ferry Local development scheme Room search project **Open Air "Green Project" Bioregion Mühlviertel** Town centre development Shared Space Friday market Mühlviertel resource plan



















- Target
 - Secure the long-term sustainability of a unique natural and recreational area
- Time frame
 - Since 1997
- Active participants
 - SOWO association
 - Ottensheim citizens
- Activities
 - Conservation and utilisation scheme
 - Fruit picking and pressing events
 - Ottensheim products





O - PRODUCTS



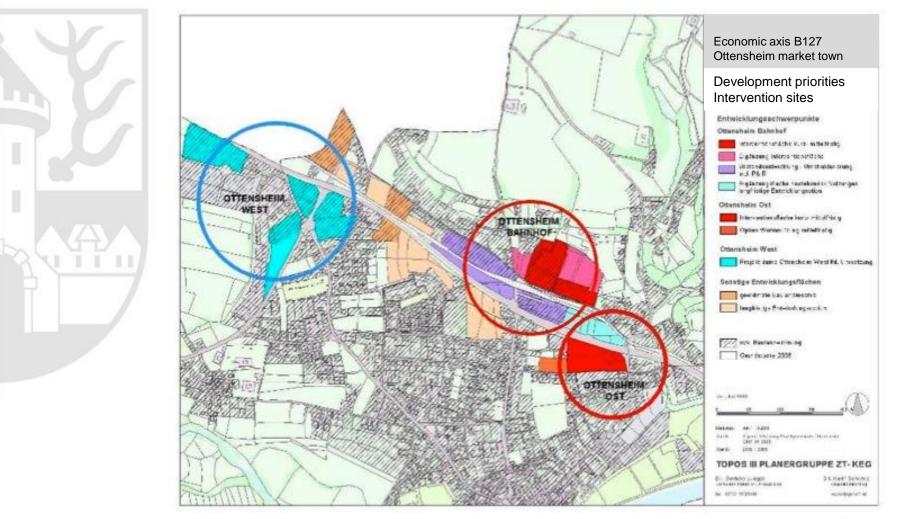




Room search project Managed grassland with fruit trees Community bicycle uwe region (Urfahr West) energy model Ottensheim products Land rehabilitation: Marktau Economic axis B127 Danube ferry Local development scheme **Open Air "Green Project" Bioregion Mühlviertel** Shared Space Town centre development Friday market Mühlviertel resource plan









- Target
 - Integrated land development
- Time frame
 - Since 2004
- Active participants
 - Experts
 - Municipal council members
 - Property owners
 - Province of Upper Austria, WKO, Euregio,
- Activities
 - Masterplan B127 study
 - Building development study
 - Awareness raising





- Achievements
 - VCO Mobility Award 2011
 - Environment & Nature Award of the province of Upper Austria 2010, 2008, 2005
 - Climate Award of the Environment Academy 2009
 - Award for competence in Climate Change Mitigation 2009, 2007
 - Competition of ideas 2007
 - Friedrich Moser Acclaim Award of the University of Technology, Vienna, 2006
 - Innovation Award of the province of Upper Austria 2005



O – ART, CULTURE, CREATIVITY















O – OPEN POLICY









THE FUTURE

needs not our fear but our hope not our resignation but our judicious optimism not our indifference but our productive curiosity (Kurt Sontheimer; transl.)

